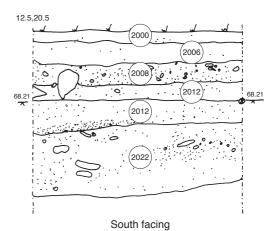
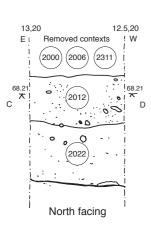
Trench 2 Level 112 Section 201

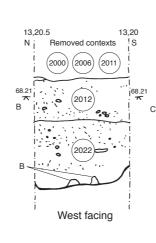
12.5,20.5 13,10.5 W 2000 E (2006) (2011) 68.21 A (2012) B South facing

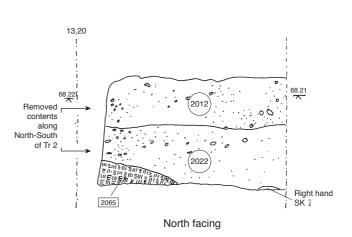
12.5,20 12.5,20.5 S 2006 2000 N 2000 N 2000 N 2000 N 2000 N 2001 N 2000 N 20000 N 2000 N 2000

Trench 2 Level 112 Section 202







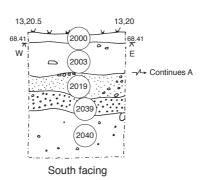


Section 203

10.5,16 10.5,16.5
68.41 2000 68.41
S 2003 N

(2019) 2040
C 2040
C 2040
C 2040
C 2040

Section 204



Section 204 To show wall in Baulk Plan

